

H2 GEOGRAPHY

Physical Geography

9730/01

15 Sept 2016

3 hours

INSERT

READ THESE INSTRUCTIONS FIRST

This INSERT contains the Figures and Photograph referred to in the questions.

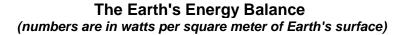
Photograph A for Question 1

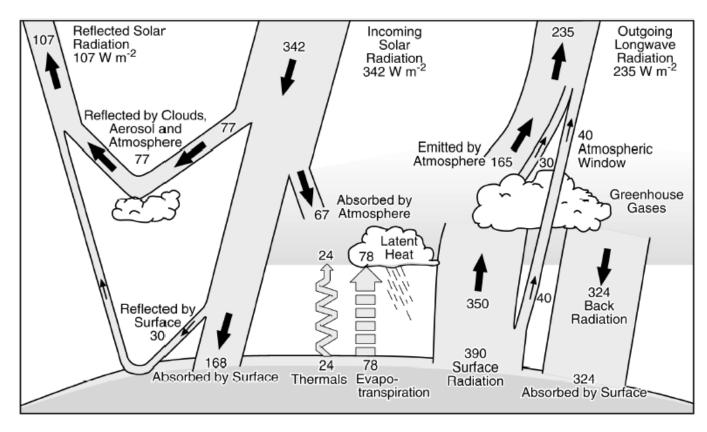
Spitzkoppe, a granitic landform in Namibia, Africa



Source: http://www.thousandwonders.net/Spitzkoppe

Fig. 1 for Question 2





source: Kiehl and Trenberth, 1997

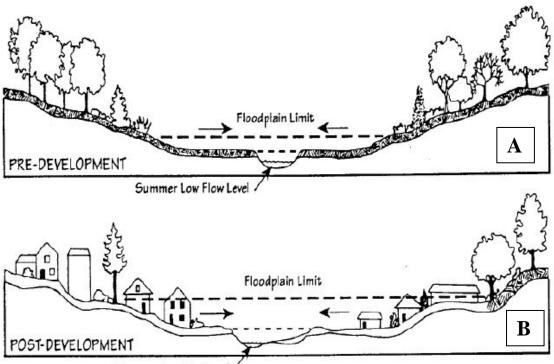


Fig. 2 for Question 3 Land use changes and its impact on permeability

Summer Low Flow Level /

Photograph B for Question 4 Slope failure at Washington state over the Stillaguamish river



Source: http://edition.cnn.com/2014/03/23/us/washington