Class	Adm No

Candidate	Name:	
Candidate	mame:	





2015 Promotional Examination 2

Pre-university 2

GEOGRAPHY (HIGHER 1)

8812/01

INSERT 1

31 Aug 2015

3 hours

INSTRUCTIONS TO CANDIDATES

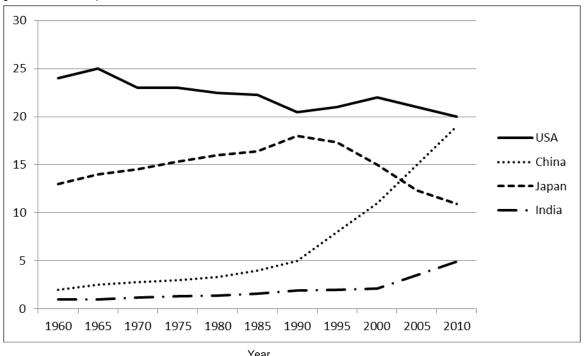
This insert contains all the Figures, Table and Photographs referred to in the question paper.

Fig. 1 for Question 1
Selected List of Recent Earthquakes in the Asia-Pacific Region

Year	Magnitude	Fatalities	Location
2004	9.1	227, 898	Off the Western Coast of Northern Sumatra, Indonesia
2008	7.9	87, 587	Eastern Szechuan, China
2003	8.3	11	Kuril Islands, Japan
2005	7.6	80, 361	Kashmir Region, Pakistan
2001	7.7	20, 023	Gujarat, India
2003	8.3	0	Hokkaido Region, Japan
2012	6.8	28	Northern Region, Myanmar
2012	6.7	51	Off the Coast of Negros Oriental, The Philippines
2015	7.8	9, 018	Nepal

Fig. 2 for Question 2 Manufacturing, Percentage (%) of Total World Output

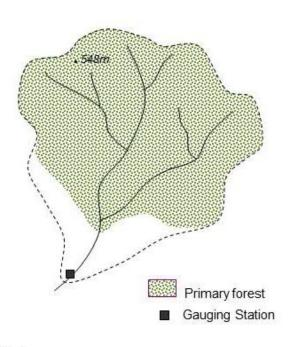
Percentage of total world output

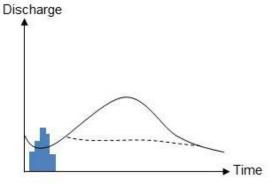


Year

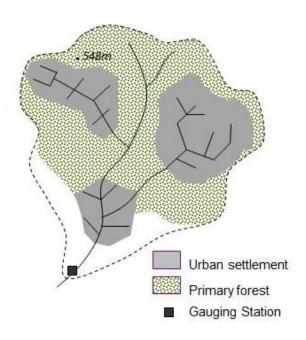
Fig. 3 for Question 3 EITHER

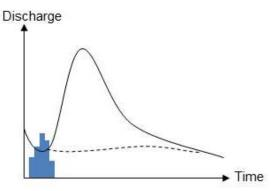
The plans and storm hydrographs of a drainage basin before and after a period of urbanisation





A) Before Urbanisation





B) After Urbanisation

Refer to Fig. 4 in Insert 2.

Fig. 5 for Question 4 EITHER

Topographical Map of Area X (Latitude 0.4°N)

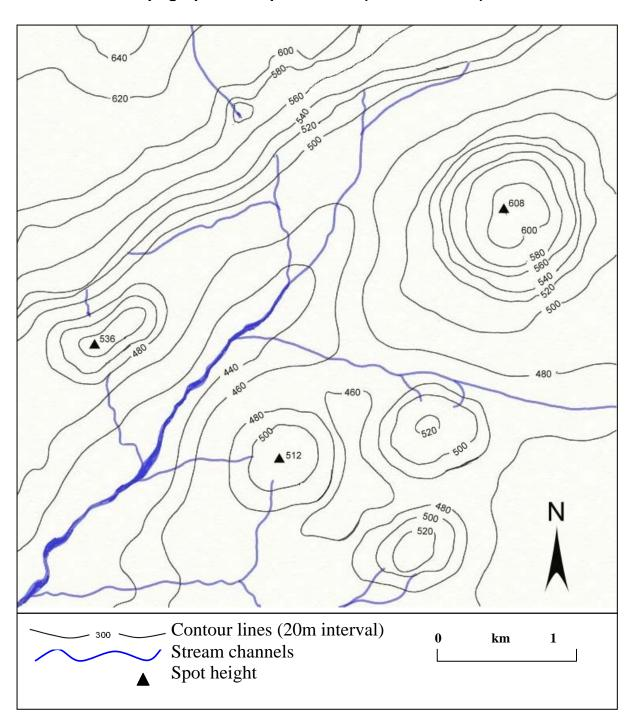
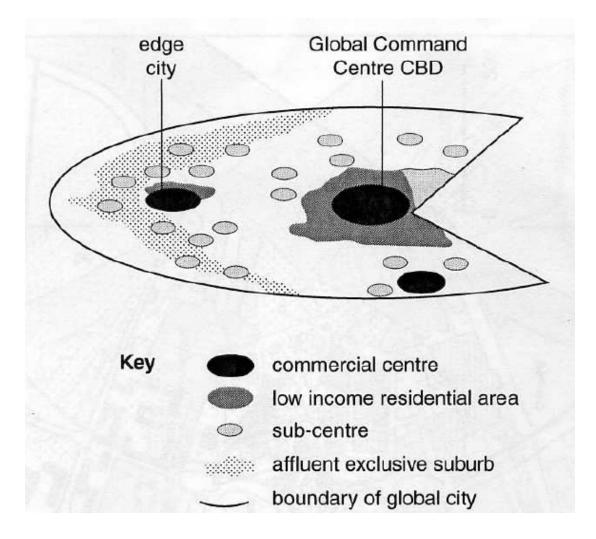


Fig. 6 for Question 4 OR A model of the post-industrial global city



Photograph 7A and 7B for Question 5 OR





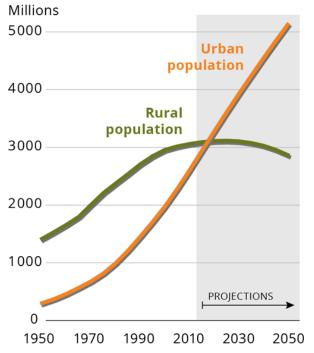
Photograph 7B



Fig. 8 for Question 8 OR Urban and rural population in developed and less developed regions, 1950 – 2050.

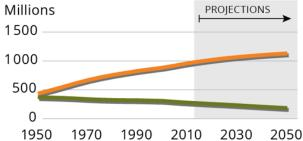
Less developed regions

Africa, Asia (excluding Japan), Latin America and the Caribbean, Melanesia, Micronesia and Polynesia.



More developed regions

Europe, Northern America, Australia, New Zealand and Japan.



~ End of Insert ~~

Copyright Acknowledgements:

Question 1 Fig. 1 © John Goh @ MI Question 2 Fig. 2 © John Goh @ MI © John Goh @ MI © David Toh @ MI

Question 3(OR) Fig. 4 http://cronodon.com/PlanetTech/Cities Structure.html (Last accessed 14 Aug 2015)

Question 4(EITHER) Fig. 5 © David Toh @ MI Question 4(OR) Fig. 6 UCLES & MOE 2007

Question 5(OR) Photograph 7A http://www.klizista-hr.com/wp-content/gallery/exibition/07 stupica grosic.jpg (Last accessed 17 Aug 2015)

Question 5(OR) Photograph 7Bhttp://static01.nyt.com/images/2014/03/23/us (Last accessed 17 Aug 2015)
Question 8 (OR) Fig. 8 UN World urbanization prospects: The 2012 revision (Last accessed 17 Aug 2015)