

H2 GEOGRAPHY

9730/01

Physical Geography

10 September 2008

INSERT

3 hours

READ THESE INSTRUCTIONS FIRST

This Insert contains the Photograph and the Figures referred to in the questions.

Fig. 1A for Question 2

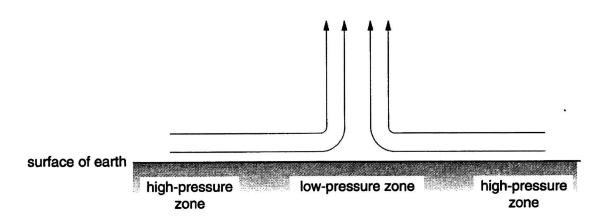


Fig. 1B for Question 2

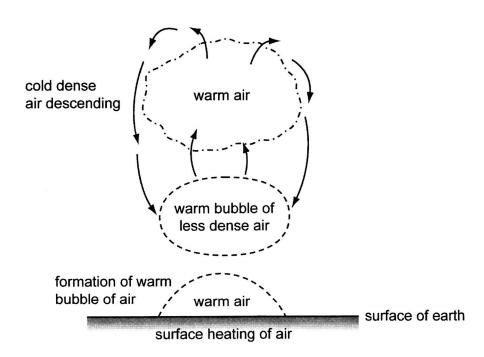


Fig. 2 for Question 3

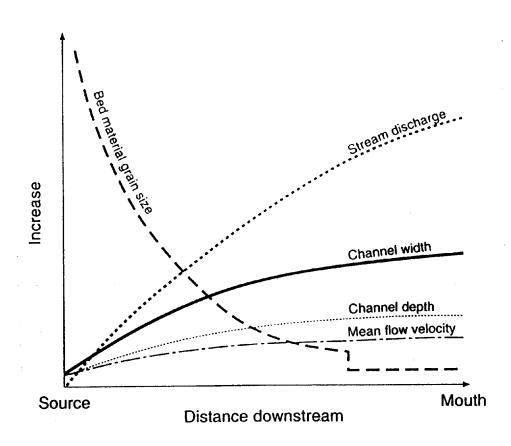
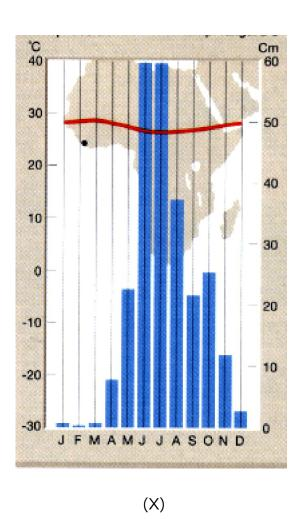
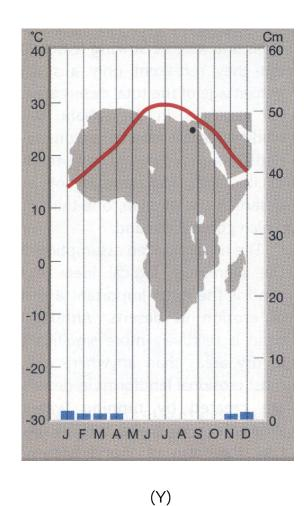


Fig. 3 for Question 4



Monrovia, Liberia (6°N 10°W) Tropical Monsoon



Cairo, Egypt (31°N 31°E) Sub-tropical Desert